Planning Committee 2 October





 Location Details

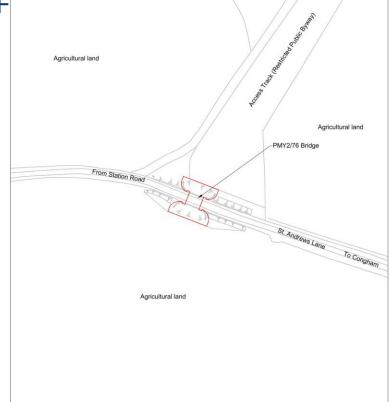
 OS Ref
 TF 703 238

 OS X (Eastings)
 570309

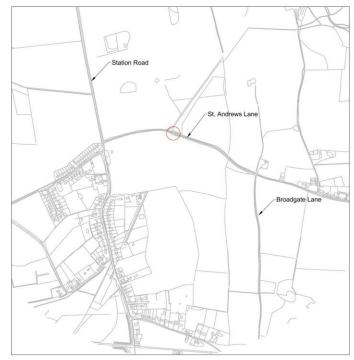
 OS Y (Northings)
 323839

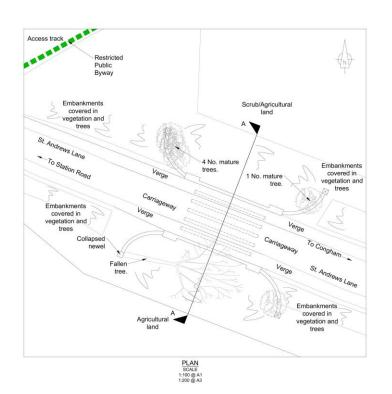
 Nearest Post Code
 PE32 1AW

Site Area 345m2



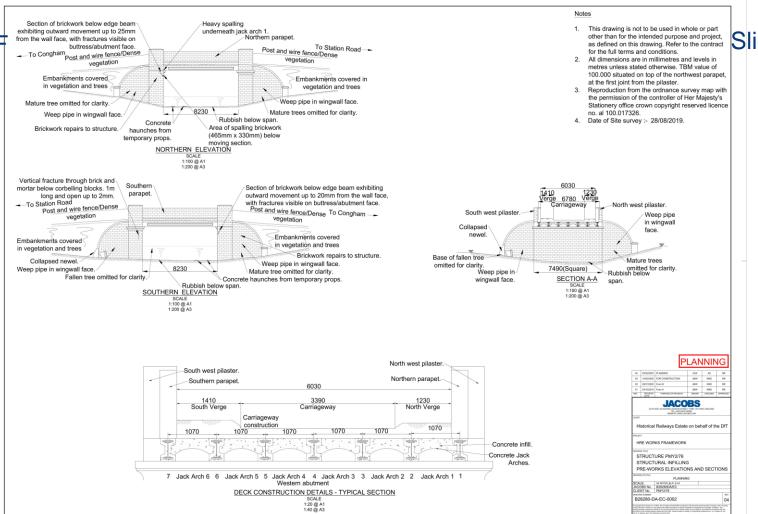
Scale 1:1000 @ A3

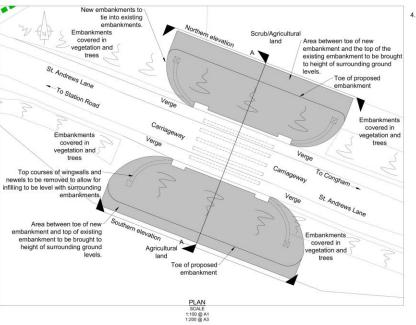




Notes

- This drawing is not to be used in whole or part other than for the intended purpose and project, as defined on this drawing. Refer to the contract for the full terms and conditions.
- All dimensions are in millimetres and levels in metres unless stated otherwise. TBM value of 100.000 situated on top of the northwest parapet, at the first joint from the pilaster.
- Reproduction from the ordnance survey map with the permission of the controller of Her Majesty's Stationery office crown copyright reserved licence no. al 100.017326.
- Date of Site survey :- 28/08/2019.





Notes

- 1. This drawing is not to be used in whole or part other than for the intended purpose and project, as defined on this drawing. Refer to the contract for the full terms and conditions.
- Slide No. 6 2. All dimensions are in millimetres and levels in metres unless stated otherwise. TBM value of 100,000 situated on top of the northwest parapet. at the first joint from the pilaster.
- 3. Reproduction from the ordnance survey map with the permission of the controller of Her Majesty's Stationery office crown copyright reserved licence no. al 100.017326.
- 4. This drawing is based on a site survey (28/08/2019) and historical drawings provided by HRE as appropriate.

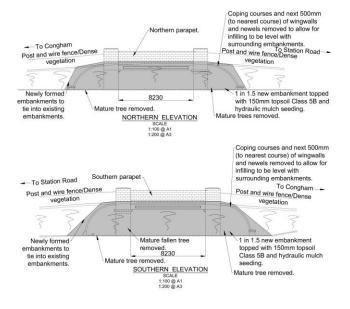
PLANNING

	347	JACO	BS	en DioLe
MEV	DATE TABLE	PLANTOIS OF HEIGHIGH	2000/4	040
01		Fore A	JMW	HM
90	25/91/2020	Force B	JMN	HM
03	14/92/2020	FOR CONSTRUCTION	MH	HIMO
04	03/02/02025	PLANNING	JOW	AS

Historical Railways Estate on behalf of the DfT HRE WORKS FRAMEWORK

STRUCTURE PMY2/76 STRUCTURAL INFILLING AS BUILT PLAN

B28280-DA-EC-0003

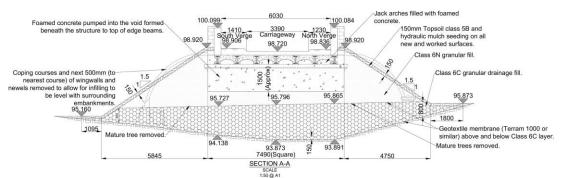


Notes

 This drawing is not to be used in whole or part other than for the intended purpose and project, as defined on this drawing. Refer to the contract for the full terms and conditions.

Slide No. 7

- All dimensions are in millimetres and levels in metres unless stated otherwise. TBM value of 100.000 situated on top of the northwest parapet, at the first joint from the pilaster.
- Reproduction from the ordnance survey map with the permission of the controller of Her Majesty's Stationery office crown copyright reserved licence no. al 100.017326.
- This drawing is based on a site survey (28/08/2019) and historical drawings provided by HRE as appropriate.



1:100 @ A3

23/00894/F View of the infilled bridge looking south with the restricted byway (right of way) to the right leading to St Andrews Lane

Borough Council of King's Lynn & West Norfolk

Slide No. 8 23/00894/F Borough Council of King's Lynn & West Norfolk View of the infilled bridge looking south

Slide

No. 9

23/00894/F View of the restricted byway (right of way) beyond the bridge King's Lynn & West Norfolk

Slide

No. 10

23/00894/F Borough Council of King's Lynn & West Norfolk View of the infilled bridge looking north

Slide No. 11

Slide No. 12



View of the field beyond the bridge looking south

Speaker Graeme Bickerdike







PHOTOS FOR ILLUSTRATION PURPOSES ONLY: CONGHAM BRIDGE **NOT** SHOWN 23/00894/F 9°C 48°F 2021/10/22 15:54:00

PHOTO FOR ILLUSTRATION PURPOSES ONLY: CONGHAM BRIDGE **NOT** SHOWN













Speaker Fiona Smith



Historical
Railways Estate
Keeping safe more than 3,100 former railway structures across
Great Britain

Slide No. 24

Congham Road Bridge - PMY2/76 Planning Application: 23/00894/F Images

The underside of the bridge suffered with fractures prior to our management. A temporary support (left image) was put in place in December 2010, followed by urgent repair works in January 2011 (right image)





Photos from 2019 of the east abutments show fractures in the abutment again.

Repair works failed to safely resolve the fundamental issues with the bridge moving.







Close up photo of fracture in north side abutment, fracture measuring 25mm.



Concrete encasement around each beam had also fractured (highlighted) and spalled.





Slide No. 25

The deterioration of the concrete encasement resulted in corrosion within the girders on each of the bridge's seven beams.





The site had become a fly tipping area and had been historically graffitied.





Slide No. 26

Views of the landscape



North of the bridge February 2020



South of the bridge February 2020



Slide No. 27



Borough Council of King's Lynn &

West Norfolk

Discretimer: This drawing's copyright belongs to Norwich Architects It cannot be used or copied by any other consultant All dimensions are to be checked and confirmed on site prior to commencing work. Only use indicated dimensions, do not scale from this drawing

Ensure all pre-commencement Planning Conditions are discharged prior to commencing work on site. Ensure any Cit. Payments are completed prior to commencing work on site.

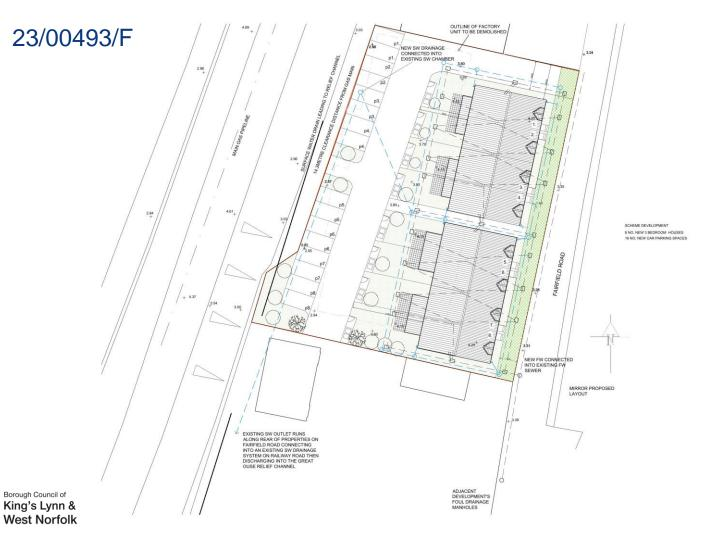
Ensure CDM 2015 Requirements have been fulfilled prior to commencing work on site.











This drawing's copyright belongs to Norwich Archite It cannot be used or copied by any other consultant All dimensions are to be checked and confirmed on site prior to commencing work. Only use indicated dimensions, do not scale from this drawing

Ensure all pre-commencement Planning Conditions are discharged prior to commencing work on site. Ensure any CIL Payments are completed prior to commencing work on site.

Ensure CDM 2015 Requirements have been fulfilled prior to commencing work on site.

Slide No. 30



64-66 Westwick Street Nerwich NR2 4SZ mob: 07810332098 email: niget.cooper@norwicharchitects.com

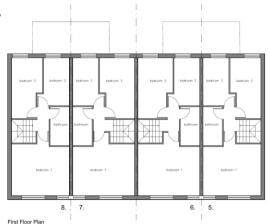
Bespoke Norfolk Group Ltd.

Project : Fairfield Road, Downham Market Norfolk

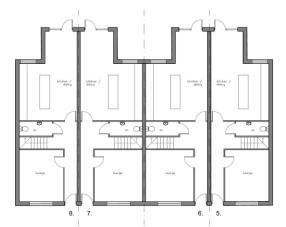
Drawing Title: Proposed Site Plan

1:200 Drawing No. FR-DM-N-SL02 July 2023





bedroom 2 bedroom 3 bedroom 3 bedroom 3 bedroom 3 bedroom 3 bedroom 3 bedroom 1 bedroom 1 bedroom 1 bedroom 1



A. 3. Wildow / Mildow / Mildow

Ground Floor Plan
Plot Floor Area = 54sqm
Plots 5 -8: Total Plot Floor Area = 102sqm / 1,098 sq.ft.

Plot Floor Area = 48sqm

Plot Floor Area = 52sqm Plots 1 -4: Total Plot Floor Area = 100sqm / 1,076 sq.ft.

Dissisions

This drawing's copyright belongs to Norwich Archites It cannot be used or copied by any other consultant. All dimensions are to be checked and confirmed on site prior to commencing work. Only use indicated dimensions, do not scale from this drawing.

Ensure all pre-commencement Planning Conditions are discharged prior to commencing work on site. Ensure any Cit. Payments are completed prior to commencing work on site.

Ensure CDM 2015 Requirements have been fulfilled prior to commencing work on site. Slide No. 32



Bespoke Norfolk Group Ltd.

Project:
Fairfield Road, Downham Market
Norfolk

1:100

December 2022

Drawing Title: Proposed Ground & First Floor Plans

NA 191

Drawing No.

FR-DM-N-05 B





SITE SECTION B-B



SITE SECTION A-A

Borough Council of King's Lynn & West Norfolk

Disclaimer:

This drawing's copyright belongs to Norwich Archites It cannot be used or copied by any other consultant. All dimensions are to be checked and confirmed on site prior to commencing work. Only use indicated dimensions, do not scale from this drawing.

Ensure all pre-commencement Planning Conditions are discharged prior to commencing work on site. Ensure any Cit. Payments are completed prior to commencing work on site.

Ensure CDM 2015 Requirements have been fulfilled prior to commencing work on site. Slide No. 33



Bespoke Norfolk Group Ltd.

Project:
Fairfield Road, Downham Market
Norfolk

Drawing Title: Proposed Site Sections

Project No.	Scale
NA 191	1:100
Drawing No.	Date
FR-DM-N-05 B	February 2023







Slide No. 35



Slide No. 36 23/00493/F



23/00493/F Slide No. 38 Carriageway in front of the site Borough Council of King's Lynn & West Norfolk

23/00493/F







Slide No. 41



Borough Council of King's Lynn & West Norfolk

Proposed Elevations Scale 1:100









West Elevation

Slide No. 42

Proposed Ground Floor Plan Scale 1:100



Proposed First Floor Plan Scale 1:100



Proposed Site Plan
Scale 1250



3D Front Perspective Not to Scale



3D Side Perspective Not to Scale



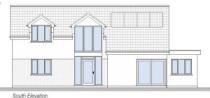


674-101

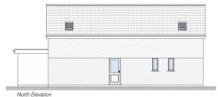
Copyright of this drawing is retained by Strata Architecture. All dimensions must be checked on site by the Contractor.

Proposed Elevations Scale 1:100

23/00348/F



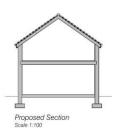






Slide No. 43















3D Side Perspective



Proposed New Dwelling Proposed Floor Plans, Elevations Section, Site and Location Plan

Drawing issued for:		Planning	
Drawn:	EA	Checked	JL
Scale(s):	As Shown	@A2 Date	17/02/2022

674-101 Copyright of this drawing is retained by Strata Architecture. All dimensions must be checked on site by the Contractor.

Borough Council of King's Lynn & West Norfolk Not to Scale

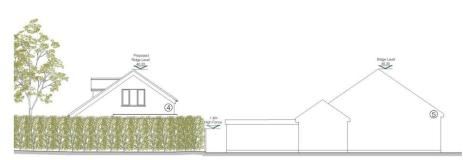
Not to Scale

Slide No. 44

23/00348/F



Proposed Street Scene (South) Scale 1:100



Proposed Street Scene (East) showing separation of No. 20 Glebe Avenue Scale 1:100



Proposed Site Plan Scale 1:500

KEY

- 1 15 Lincoln Street
- 2 14 Glebe Avenue
- 3 16 & 18 Glebe Avenue 4 Proposed Dwelling 5 20 Glebe Avenue

- 6 22 Glebe Avenue



Unit 12, Drove Orchards, Thornham Road, Holme-nest-the-Sea, Norloik, PE36 6LS Tel: 01328 738239 Web: www.strataarchitecture.com

Land to the East of Tower House 15 Lincoln Street Hunstanton

PE36 6AS

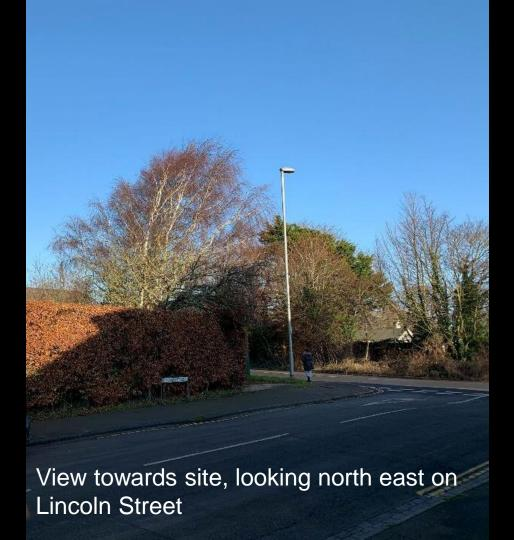
Proposed New Dwelling Proposed Street Scene

Scale(s): As Shown @A2 Date: Drawing issued for: Planning

Borough Council of King's Lynn & West Norfolk



23/00348/F View away from the site looking south from the A149 (Cromer Road)





23/00348/F View towards internal area of site, looking north east on Lincoln Street



23/00348/F Slide No. 51 View from internal area of site, looking north

Slide 23/00348/F No. 52 View from internal area of site, looking at the northern boundary

23/00348/F View from internal area of site, looking west to host dwelling



View towards site from northern neighbour

Speaker Trevor Bruce











Borough Council of King's Lynn & West Norfolk

Our ref: 22/00215/TREECA Please ask for: Richard Fisher Direct dial: (01553) 616386 Direct fax: 01553 616652 E-mail: richard.fisher@west-norfolk.gov.uk



Executive Director

Slide No. 59

Stuart Ashworth

Joyce c/o Arborcraft Mr James Joyce 33 Hunstanton Road Heacham PE31 7JY

Assistant Director Environment and Planning

Status:

Conservation Area

Decision: Delegated

23 November 2022

Dear Sir or Madam

APPLICATION FOR TREE WORK

APPLICATION NO: 22/00215/TREECA DESCRIPTION: T1 Tamerisk, T2 Laburnum, T3 Pyracantha, T4 pear, T5 apple, T6 apple, T7 pear, T8 apple, T9 spruce, H1 Leylandii, H2 Privet Fell all. All in poor condition, or problematic location. LOCATION: 15 Lincoln Street Hunstanton Norfolk PE36 6AS

I refer to your application for Tree Work received 16 November 2022.

Further to my inspection on 22 November 2022, I can confirm that the Council has No Objection to the works detailed above.

I confirm that because the above works will not have a significant impact within the Hunstanton Conservation Area, this Council has No Objection to them proceeding

Please note that all works should be carried out to modern safety and technical standards. Final pruning cuts should be made to a branch collar or a suitable growing point.

This letter of consent will remain valid for 2 years from the date of writing.

Prior to any tree works being carried out it is recommended that the tree(s) are inspected to ascertain the presence of any legally protected species (in particular birds, bats and badgers) that are likely to be affected by the approved works. If any protected species are discovered advice should be sought from appropriate organisations (RSPB or Natural England).

This letter does not convey any rights to enter upon land not in your ownership or to carry out any work on or over land not in your ownership without first obtaining the express consent of the owner of the land concerned.

Yours Faithfully,

Richard Fisher Arboricultural Officer


www.west-norfolk.gov.uk

King's Court, Chapel Street, King's Lynn, Norfolk PE30 1EX Tel: (01553) 616200 DX 57825 KING'S LYNN

Chief Executive - Lorraine Gore










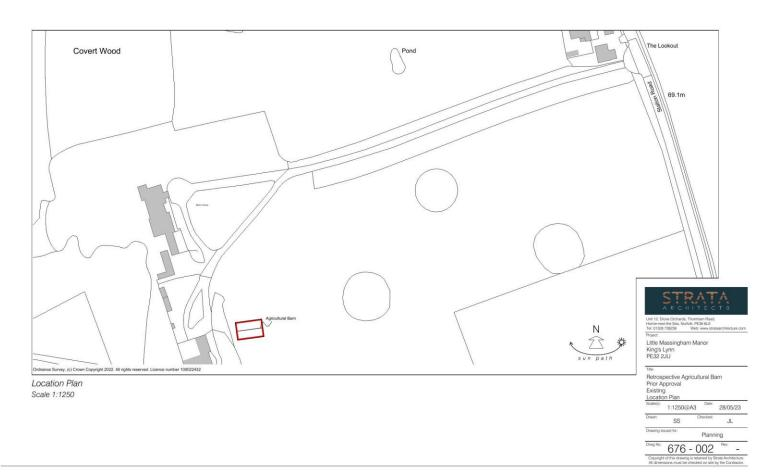






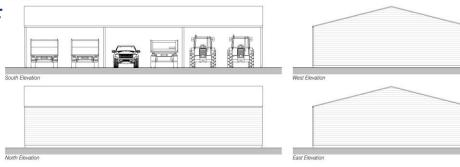



23/01104/F Slide No. 63

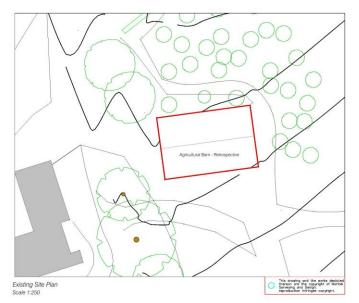


Borough Council of King's Lynn & West Norfolk

Existing Elevations Scale 1:100







Slide No. 64

Material Legend:

Walls - Timber Cladding on Steel Frame Roof - Corrugated Steel

Doors & Windows - N/A



Unit 12, Drove Orchards, Thornham Road, Holme-next-the-Sea, Norloik, PE36 6LS Tel: 01328 738239 Web: www.strataarchitecture.com

Little Massingham Manor King's Lynn PE32 2JU

Retrospective Agricultural Barn Prior Approval

28/05/23

Planning

676 - 001

Borough Council of King's Lynn & West Norfolk









23/01104/F Borough Council of
King's Lynn &
West Norfolk Southern elevation of the building

Slide

No. 67

23/01104/F Borough Council of
King's Lynn &
West Norfolk Southern elevation in context

Slide

No. 68



Slide No. 69

Borough Council of King's Lynn & West Norfolk





23/01104/F Borough Council of King's Lynn & West Norfolk Building in context with existing buildings on site



Slide No. 72

Borough Council of King's Lynn & West Norfolk



Slide No. 73





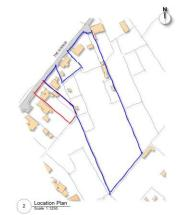




23/01104/F King's Lynn & View south-westwards up the access drive towards the building West Norfolk







DO NOT SCALE FROM THIS DRAWING

DO NOT SCALE PROM THIS DRAWING This desire is a pink and must not be scaled ascept Aries explaint for planning submissions. All new and establing dissessions and leafle shown on the dayings to be desired prior to commencement of seak, and any dissespendies to be reported to City, lend Architects.

Any construction work partied out prior to meeting all resecusely appearable to artistly at the clients risk.

Slide No. 79





Location Plan

01



DO NOT SCALE FROM THIS DRAWING

DO NOT SCALE PROM THIS DRAWWOOD This desire is a pink and reset not be scaled strong when explaint for plenning subjections. At new said midding dimensions and leasts shown on the disorings to be checked prior to correspondence of seak, and any disoriporation to be reported to City/land Architects.

Any construction wash partial and prior to most approach in artifally of the olderty sisk.

> basing is the copyright of Cliniand Architects and shall not any vely send, modified or reproduced without their prior consent.



Slide No. 80



The Glass House, Lyotted Gardens arteri Greet Muselfied Nation 1731 94W

info@claylanderchilects.co.uk wer construct

Replacement D 14 The Avenue Brookvilla

Proposed Site Plan

DATE GEOGRAPH SEE DIMANUS FILMER BE DATE GEOGRAPH SEE DIMANUS FILMER BE DATE OF THE SEE DATE O

Borough Council of King's Lynn & West Norfolk

3 Proposed Site Plan Scale: 1:500















4 Rear Elevation
Scale: 1:50



No. 81

DO NOT SCALE FROM THIS DRAWING.
This dreaming is a print and must not be solved except where reactions for planning submissables. An insert and existing differentiations and levels shown on the changes to be chronical point to communications of sixth, and any decreasables to be reacound to Challand Architecture.

PLANNING

THE COLUMN TO THE CO

The Glazz Hause, Lyrinal Gardens, Lyrinde Read, Munched, Nortek, IP26 I Gregorian Control was a laylander BNCI Macement Dwelling

Replacement Dwe 14 The Avenue Brookvilla

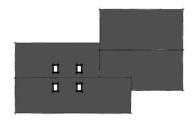
Elevations

SCALE PAPER SEE DAMPING TRABETE SEMI DATE (1905/2033 O4 GENNIN INC. SEE ASSERT CHEORE CLERK MANO











PLANNING

PLANNI

2233

DO NOT SCALE FROM THIS DRAWING.
This dreaming is a print and must not be solved except where recided by planning submissables. An insert and existing differentiations and levels shown on the change to be chronical poor to communications of wide, and any decreasables to be recorned to Challand Architecture.

Slide

No. 82



23/00914/F 📱















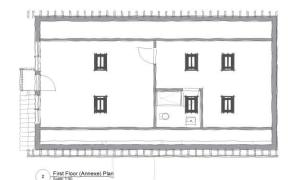
GARAGE

5 Rear Scale: 1:100



1 Ground Floor (Garage) Plan Scale: 1:50

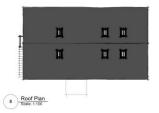
CARTLODGE



GARAGE



7 Perspective Sketch Scale: 1:100



PLANING

BLANING

BLA

DO NOT SCALE FROM THIS DRAWING.
This drawing in a print and must not be staked second
where recided for planning submissions. All new and
existing dimensions and levels plean on the thereings to
be thrested point to commencement of assist, and any
decreaseries to be repointed to Chiplant Administry.

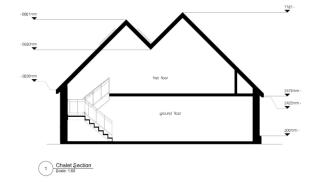
Slide

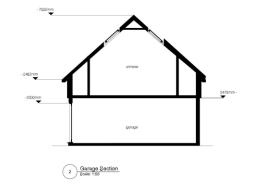
No. 83

The Gloss Hause Lythiad Godenie
Lightod Road, Mandoot Habite, 1998 19 W
rind) Vindendeurländs anså
enne skylandeurländs
contract
Perplacement Dwelling
14 The Avenue
Brookelills
Norfolk

Garage Plans

COLIC PAPER SOC IMAGINE INABELIN PROVIDE CONTROL COLOR COLOR





Borough Council of King's Lynn & West Norfolk

DO NOT SCALE FROM THIS DRAWING

DO NOT SCALE PROM THIS DRAWNING. The dwing is a pint and mat not be soled except where recircle for pletning solenisons. All new and existing dimensions and least often on the disenting to be shedned prior to commonwhere of work, and any elempendies to be reported to Cityland Architects.

Slide No. 84



80



23/00914/F West Norfolk

West Norfolk

West Norfolk

West Norfolk

Slide

No. 86







23/00914/F King's Lynn & View east to the eastern boundary West Norfolk

Slide

No. 89

23/00914/F Borough Council of King's Lynn & View south to the rear boundary West Norfolk

Slide

No. 90

Slide No. 91

Borough Council of
King's Lynn &
West Norfolk View southwest to the southwest boundary and No 12 (rear)

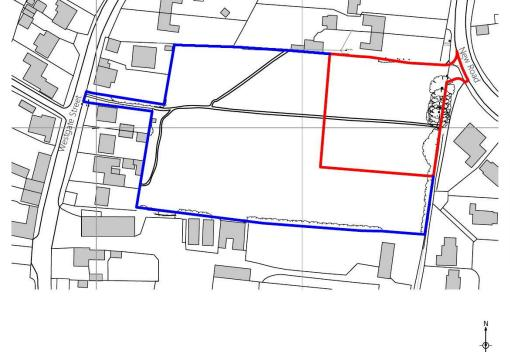
Slide No. 92



View from Main Road, Brookville, looking southeast towards the site



23/00056/F Slide No. 94





10 20 30 40 50

Slide No. 95

1:200 @ A1







Front Elevation

Rear Elevation

Side Elevation





Side Elevation

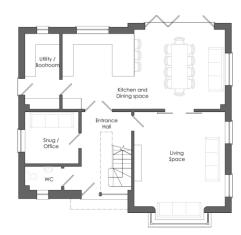
Plots
1.8.3 (mirrored)

Materials
Red brick
White render
Red pantile
Firit





First Floor 1:50



Ground Floor 1:50

Slide No. 97



Plots 1 & 3 (mirrored)

Materials Red brick

White render

Slide No. 98





Side Elevation



Rear Elevation





Side Elevation

Plots 2 & 5 Materials Red brick Timber cladding Red pantile

В	03/02/23	Finished floor levels in	cluded	
A		Flint detail added to the	ont elevation	
Date	Person	Descriptions		
		_//		
		-////		
	1		///	
		VERT	FX	
	V	ARCHITE	CTURE	
			7 M	
2-	Significant expectation of the control of the contr	eckins.co.uk www.verfer incl. Hunstanton, Nottok 7536 Dollegotis Norwich, Nottok nik	orchitecture.co.uk 6EA feb 01485 530286	
Project				
Lan	d off Nev	Road, Shouldh	am	
		- 1101101-01-01-01-01		
Subject		B Elevations		
HOL	ise type i	Elevations		
Date		Sooki		
06/	12/22	1:50 @ A	1:50 @ A1	
1.57		0.000.000.000		
Project		Dealing No.:	Revisions	
21	270	0.7	B	

Slide No. 99



First Floor 1:50





Plots 2 & 5

Materials Red brick

White render

Red pantile

Slide No. 100





Front Elevation

Side Elevation





Rear Elevation

Side Elevation

Plots
4

Materials
Red brick
Timber cladding
Red pantile
Flint

A COSTS Part and address that excellent excellent from the cost of excellen



First Floor 1:50



Ground Floor 1:50

Slide No. 101



Plots

Materials Red brick

Red pantile

Timber cladding

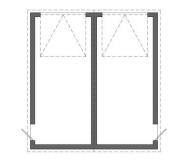


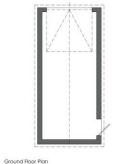
Side Bevalion

Slide No. 102









Rear Elevation



Ground Floor Plan

Borough Council of King's Lynn & West Norfolk

90

Slide No. 103





Slide No. 104

23/00056/F Borough Council of King's Lynn & West Norfolk New Road, street scene to north of New Road access

Slide 23/00056/F No. 106 Application site, looking north Borough Council of
King's Lynn &
West Norfolk

Slide 23/00056/F No. 107 Application site and existing PROW Borough Council of King's Lynn & West Norfolk

Slide No. 23/00056/F 108 **Existing PROW** Borough Council of
King's Lynn &
West Norfolk

23/00056/F Existing PROW, and neighbouring dwelling to south Borough Council of
King's Lynn &
West Norfolk



Borough Council of
King's Lynn &
West Norfolk

23/00056/F

Slide No. 111



Borough Council of
King's Lynn &
West Norfolk









Slide 23/00056/F No. 115 Application site, looking west Borough Council of King's Lynn & West Norfolk

23/00884/F





23/00884/F

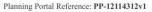
Date Produced: 17-May-2023

Scale: 1:1250 @A4

Slide No. 117



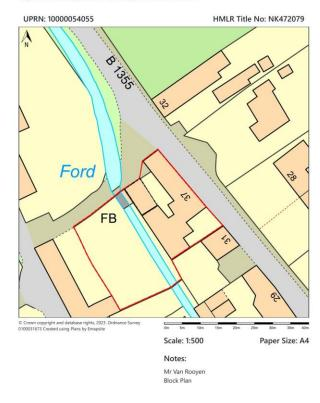








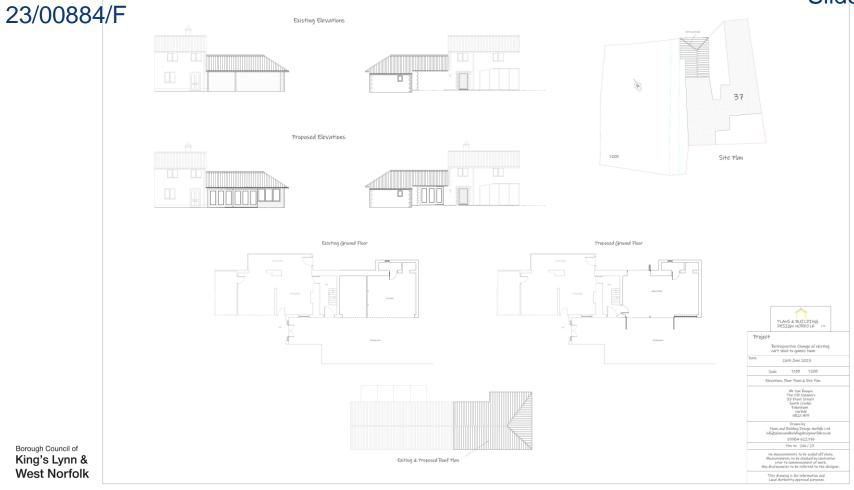
Powered By Terra Quest











Borough Council of King's Lynn & West Norfolk









23/00884/F Borough Council of
King's Lynn &
West Norfolk Courtyard Area

23/00884/F Borough Council of King's Lynn & West Norfolk Front of games room

23/00884/F





23/00884/F Rear (west) of games room Borough Council of
King's Lynn &
West Norfolk

23/00848/F



23/00848/F CONSTRUCTION DESIGN A MANAGEMENT REGULATIONS 2015 SITE PLAN KEY Side Elevation (E) Front Elevation (N) Side Elevation (W) Rear Elevation (S) Location Plan Section A-A FOR APPROVAL SWANN EDWARDS Ground Floor Plan Source Edwards Architecture Limited, Swarce Edwards Architecture, Black Born, Fen Road, Guyhon, Wiebech, Cantel, PE-13 4AA Borough Council of King's Lynn & West Norfolk

Slide

No. 127





23/00848/F Borough Council of
King's Lynn &
West Norfolk Stoke Road, neighbours to west

23/00848/F



Slide No. 131

Borough Council of
King's Lynn &
West Norfolk

23/00848/F Application site and protected trees Borough Council of King's Lynn & West Norfolk

23/00848/F Borough Council of
King's Lynn &
West Norfolk Existing dwelling

23/00848/F



Slide No. 134

Borough Council of King's Lynn & West Norfolk

23/00848/F Existing barn Borough Council of
King's Lynn &
West Norfolk

Slide 23/00848/F No. 136 Existing barn and looking south from site. Borough Council of
King's Lynn &
West Norfolk

23/00848/F Looking south from site. Borough Council of
King's Lynn &
West Norfolk

Slide

No. 137

23/00848/F



23/00848/F Opposite application site Borough Council of King's Lynn & West Norfolk

23/00848/F Opposite application site Borough Council of King's Lynn & West Norfolk